

# Preparation of Australia's southern bluefin tuna catch and effort data submission for 2021

### P.I. Hobsbawn

Research by the Australian Bureau of Agricultural and Resource Economics and Sciences

Working Paper CCSBT-ESC/2208/12 prepared for the CCSBT Extended Scientific Committee for the 27th Meeting of the Scientific Committee, 29 August – 6 September 2022

Technical Report 22.07



#### © Commonwealth of Australia 2022

#### Ownership of intellectual property rights

Unless otherwise noted, copyright (and any other intellectual property rights, if any) in this publication is owned by the Commonwealth of Australia (referred to as the Commonwealth).

#### **Creative Commons licence**

All material in this publication is licensed under a <u>Creative Commons Attribution 4.0 International Licence</u> except content supplied by third parties, logos and the Commonwealth Coat of Arms.

Inquiries about the licence and any use of this document should be emailed to copyright@aff.gov.au.



#### Cataloguing data

This publication (and any material sourced from it) should be attributed as: Hobsbawn, PI 2021, *Preparation of Australia's southern bluefin tuna catch and effort data submission for 2021*, ABARES Canberra, July, DOI: 10.25814/tpw0-qh81. CC BY 4.0.

ISSN 189-3128

Australian Bureau of Agricultural and Resource Economics and Sciences (ABARES) GPO Box 858 Canberra ACT 2601 Telephone 1800 900 090 Web <u>awe.gov.au</u>

#### Disclaimer

The Australian Government acting through the Department of Agriculture, Fisheries and Forestry, represented by the Australian Bureau of Agricultural and Resource Economics and Sciences, has exercised due care and skill in preparing and compiling the information and data in this publication. Notwithstanding, the Department of Agriculture, Fisheries and Forestry, ABARES, its employees and advisers disclaim all liability, including liability for negligence and for any loss, damage, injury, expense or cost incurred by any person as a result of accessing, using or relying on any of the information or data in this publication to the maximum extent permitted by law.

#### **Professional independence**

The views and analysis presented in ABARES publications, including this one, reflect ABARES professionally independent findings, based on scientific and economic concepts, principles, information and data. These views, analysis and findings may not reflect or be consistent with the views or positions of the Australian Government, or of organisations or groups who have commissioned ABARES reports or analysis. More information on professional independence is provided on the ABARES website at: <a href="https://www.agriculture.gov.au/abares/about/research-and-analysis#professional-independence">https://www.agriculture.gov.au/abares/about/research-and-analysis#professional-independence</a>

#### Acknowledgements

Work was supported by the Fisheries Resources Research Fund and ABARES.

# **Contents**

Sur	nmar	y	iv
Int	roduc	tion	1
1	Data	Sources	2
	1.1	Daily Fishing Logs Database	2
	1.2	Catch Disposal Database	3
	1.3	PISCES Database	3
	1.4	Tow Cage Size Monitoring Database	3
	1.5	Fisheries Observer Database	4
	1.6	Data Warehouse	4
2	Data	Preparation	6
	2.1	Definition of Seasons	6
	2.2	Spatial Definitions	6
3	Data	Validation	7
	3.1	Data Management Systems	7
	3.2	Cross-Verification of Datasets	7
4	Closi	ing Remarks	8
Ap	pendi	x A: Example Scientific Logbook Forms (AL06, TPB03A, PS01A)	9
Ap	pendi	x B: Example Catch Disposal Forms (CR4A. SBT03B, SBT04B)	12
Ap	pendi	x C: Tow Cage Size Monitoring Report	15
Ap	pendi	x D: Flow of Data from Data Sources to Reports	17
Ref	ferenc	ces	20

# Summary

On behalf of the Australian Government, the Australian Bureau of Agricultural and Resource Economics and Sciences (ABARES) has compiled aggregated catch and effort, catch by fleet, raised catch, catch at size, and non-retained catch for submission to the Commission for the Conservation of Southern Bluefin Tuna (CCSBT). This has been compiled from a number of databases including daily fishing logbooks, catch disposal records and fisheries observer reports, collected and managed by the Australian Fisheries Management Authority. The Australian catch of southern bluefin tuna from the surface (purse seine) fishery is also sampled by contracted field staff prior to release into farm cages. The sample data include size and weight measurements that are used to calculate representative size distributions and average weights.

PARQUET files in the Azure Data Lake, spreadsheets and Synapse workflows are used to integrate and process the source data sets and create the data files required for the CCSBT data exchange. This report provides copies of data collection forms, as well as flow charts illustrating the data integration procedures. The paper also describes the data validation procedures.

# Introduction

The Australian Bureau of Agricultural and Resource Economics and Sciences (ABARES), within the Australian Government Department of Agriculture, Fisheries and Forestry (the department), provides data reports each year to the Commission for the Conservation of Southern Bluefin Tuna (CCSBT) as part of the annual data exchange (CCSBT 2012). In June 2022, the following reports were submitted to the data exchange:

- Aggregated Catch and Effort data 2020 and 2021
- Raised Catch 2020 and 2021
- Total Catch by Fleet 2020 and 2021 (quota and calendar year)
- Catch at Size data 2020 and 2021
- CPUE series (GAMM)

Non-retained Catch data are still outstanding.

The following reports are also provided directly to the data exchange by the Commonwealth Scientific and Industrial Research Organisation (CSIRO):

- Tag Releases/Recoveries and Reporting Rates
- Direct Ageing data
- Catch at Age data
- Raised Catch-at-Age for the Australian Surface Fishery
- CPUE series (nominal)

Preparation of the CSIRO data sets is described in separate papers (e.g. Preece et al. 2004; Eveson 2011).

# 1 Data Sources

In recent years, the Australian Fisheries Management Authority (AFMA) have developed a Data Warehouse that draws together data from various tables within the original databases (Daily Fishing Logs, Catch Disposal, PISCES and Observer databases). These original databases have evolved over time, with changes to logbooks, the introduction of electronic logbooks (e-logs) and transfer of catch disposal data to the licencing database (PISCES). Not all data are drawn into the data warehouse, however, it is still possible link back to necessary tables in the original databases for most purposes when required.

Also, the introduction of electronic-monitoring (e-monitoring) has meant that from 1 July 2015 observers are no longer deployed on longline vessels and length measurements are now obtained solely from port sampling rather than at time of catch.

There were four sources of data used to produce the data reports. These were: Daily Fishing Logs Database; Catch Disposal Database; Tow Cage Size Monitoring Database; and Fisheries Observer Database.

# 1.1 Daily Fishing Logs Database

The Daily Fishing Logs Database is maintained by AFMA and contains data collected from logbooks that fishers are required to complete. The logbooks of relevance to southern bluefin tuna (SBT) catch for the 2021 data submission were the AL06 (pelagic longline), TPB03A (purse seine and pole log for farmed SBT), and PS01A (purse seine log for non-farm SBT). See Appendix A for samples of these logbooks. Electronic logs are also used by AFMA, collecting the same information as the paper logbooks. Each fishing operation is given a unique identifier in the Daily Fishing Logs Database and tables are linked using this identifier. The following tables are required from this database:

- 1) **Operations** contains information on each operation, including start latitude, start longitude and vessel identifier.
- 2) **Catch** contains a separate record for each species caught, together with the number of fish caught and estimated weight of the catch.
- 3) **Elect\_Shot\_Detail** contains depth and position information for e-logs.
- 4) **Fishing\_Effort** contains fishing method used and fishing effort information (e.g. number of hooks for longline operations; search hours for purse seine operations).
- 5) **Operation\_Longline** contains other information on longlining operations (e.g. length of mainline).
- 6) **Operation\_Pole** contains other information on poling operations (e.g. number of poles used).
- 7) **Vessel** contains information on each licensed vessel; vessel name is used to identify individual vessels when determining the number of vessels that fished.
- 8) **Tow\_Cage\_Transfer** contains information on each transfer of fish from the capture vessel to the tow cage in each purse seine operation. Provides the link between the Daily Logs Database and the OtherInfo table produced from the Tow Cage Size Monitoring Reports.

# 1.2 Catch Disposal Database

The Catch Disposal Database is used by AFMA for quota monitoring and contains data collected from the CR4A (SBT Catch Disposal Record; all methods except purse seining for farms), SBT02 (SBT Farm Catch Disposal Record – Purse Seine Boat) and SBT04B (SBT Farm Catch Disposal Record; purse seining for farms). See Appendix B for samples of these forms. The following tables are required from this database:

- 1) Catch Disposal contains information on trip start and end dates.
- 2) **Landing** contains information on species caught, numbers of fish caught and weight of catch.
- 3) **Fishing\_Method** provides the fishing method information.
- 4) **Tow\_Catch\_Transfer** contains identification of capture vessel for purse seine operations.

# 1.3 PISCES Database

PISCES is the licencing database. Landings data and quota monitoring has been moved into this database. The relevant tables for this database are now:

- 1) **CDR\_Catch\_Disposal** contains general information about the landing, such as trip end date and fishing trip id.
- 2) **CDR\_Operator\_Landing** where there is no receiver information, operator reported catches are used.
- 3) **CDR\_Receiver Landing** contains information about the catch, as reported by the receiver.
- 4) CDR\_SBT, CDR\_SBT03, CDR\_SBT03\_Mortality, CDR\_SBT04, CDR\_SBT04\_Transfer SBT information is kept in these separate table which store information about the SBT farm sector, such as tow cage information and transfers to farm cages.

AFMA create a single landings table in their Data Warehouse, which combines the Catch Disposal Database with the PISCES Database. However, this does not include the fishing method. ABARES has developed queries to append PISCES data to the Catch Disposal Database in such a way that fishing method is included and code changes have been accounted for.

# 1.4 Tow Cage Size Monitoring Database

Tow cage size monitoring data are collected by Seatec Pty Ltd, a company contracted to AFMA, and its primary purpose is for estimation of total weight of SBT in tow cages prior to transfer of fish to farm cages. In 2006, the then Bureau of Rural Sciences (now the Australian Bureau of Agricultural and Resource Economics and Sciences; ABARES) developed a database for Protec Marine to record this information, the Tow Cage Size Monitoring Database, replacing a series of spreadsheet forms. From the 2016–17 season, Seatec have been using a version of this database for this purpose. Data for the 2006–07 and previous fishing seasons were then entered into this database from the original spreadsheets. From December 2007, data were entered directly into the database rather than using spreadsheets as an intermediate step. The database has been used as the source of SBT length samples for the purse seine component of the Catch at Size reports for 2008 to 2017 submissions. A sample of one of the reports produced by the database is given in Appendix C.

For each tow cage, fish were sampled until 100 fish (40-fish prior to 2012) weighing 10 kg or more were measured and weighed. The length and weight of all fish sampled were entered into the database, including fish smaller than 10 kg, as were the total number of fish transferred to farm cages. Data were then collated to produce a table of statistics for each tow cage, named Analysis – OtherInfo, which was used in preparation of Raised Catch and Total Catch by Fleet reports (see Appendix D). The raw lengths and weights of all sampled fish for the year were combined and used in conjunction with the Daily Fishing Logs data to prepare the Catch at Size report.

In the 2010–11 fishing season, stereo video was used to measure fish lengths and determine the average weight for some of the tow cages. These data were initially recorded in another database. However, for the purposes of the data preparation, all necessary data were migrated to the Tow Cage Size Monitoring Database.

# 1.5 Fisheries Observer Database

AFMA employs fisheries observers to collect data on board fishing vessels in a number of fisheries. Observer coverage of pelagic longline vessels has been variable between 2001 and 2015, mainly concentrated in the Eastern Tuna and Billfish Fishery. A database of observed fishing operations is maintained by AFMA, including records of retained and discarded catch and biological data collection including length measurements. Length data collected by observers were used to compile the longline and trolling components of the Catch at Size reports for 2013 and 2014. The AFMA observer data were also used to produce the "Non-retained Catches" reports for 2013 and 2014. These reports provided numbers of non-retained fish observed in the longline fishery and were not raised or imputed from logbook data. The total longline fishing effort for each 5-degree cell is provided from the Aggregated Catch and Effort report with the corresponding observed effort and non-retained catch.

AFMA implemented a new Observer Database in September 2008, so this new database was used for the 2014 data submission. The following observer database tables contributed data to the Non-retained Catches report:

- 1) **Activity** describes vessel activity (e.g. setting, hauling, searching and time, location, environmental conditions).
- 2) **Opn\_Biological** describes biological attributes of animals caught including life status of retained and discarded fish.
- 3) **Opn\_Biological\_Length** gives the length type and length measurement of each sampled fish.
- 4) **Vyg\_Project** provides the name of the project under which the observer was operating.

Port sampled lengths were provided by AFMA in a spreadsheet for use in the longline length frequency submission for 2015.

#### 1.6 Data Warehouse

Single tables have been created to bring data from the disparate areas together for easier access. The key tables in the warehouse are:

1) **Fact\_CDR\_Boat\_Landing\_Spcs** – draws together the Catch Disposal Database and the PISCES Database to create a single table with a complete time series of landings data.

- 2) **Fact\_Fishery\_Boat\_Operation** draws together data from the various tables in the Daily Fishing Logs Database to produce a single table with shot date, position and effort information. It retains the original record number so that it can link back to the Daily Fishing Logs Database at any time, when required.
- 3) **Fact\_Fishery\_Boat\_Optn\_Species** draw together data from the various tables in the Daily Fishing Logs Database and shows logbook recorded catches of each species in each operation.

# 2 Data Preparation

JSON-formatted files of the tables in the AFMA Daily Fishing Logs, Catch Disposal Records, Observer databases and Data Warehouse are acquired late in the first quarter of each calendar year. The data are imported to the Azure Data Lake, first converted to AVRO files and then to PARQUET files for final use. Data from the Tow Cage Size Monitoring Database was imported to the Azure Data Lake as CSV files. Synapse workflows have been created to extract the required data for the data submission. The length data for the Catch at Size reports are processed at least partly in MS Excel to enable estimation of size distributions for month-location strata that have not been sampled by observers or Seatec Pty Ltd.

See Appendix D for flow diagrams of data sources and tables used to produce the various reports. Note that with the introduction of e-monitoring in July 2015, Australia is still investigating how to prepare the Non-retained Catch component of the data submission. The flow diagram included here is how the 2014 data was prepared, using the observer data.

## 2.1 Definition of Seasons

All data reports use date of capture to sort catch records by time period, except the catch by fleet – quota year statistics. The quota year statistics use tow end date (farm purse seining) or trip end date (other methods) to define whether a catch falls within a particular season/fishing period.

# 2.2 Spatial Definitions

Since the 2003 data exchange, raised catch or catch at size data have been provided by latitude/longitude grid cells (1x1 degrees for purse seine and 5x5 degrees for longline). This was made possible for the farm sector by the introduction of the SBT03 forms. The forms enable the linking of the Tow Cage Size Monitoring Database to the Daily Fishing Logs Database, thus providing capture location information for SBT transferred from tow cages. The Aggregated Catch and Effort Report also provides spatial information; all data for this report coming from the Daily Fishing Logs Database.

# 3 Data Validation

# 3.1 Data Management Systems

AFMA maintains two systems for tracking catches of SBT in Australian waters. One system is on MS Excel spreadsheets and the other is AFMA's main Oracle database that stores all logbook and catch disposal records. These two systems are cross-referenced to ensure that data entry is correct in both systems. This process ensures validity and plausibility of data during the data entry process.

ABARES obtains copies of the AFMA Daily Fishing Logs Database and Catch Disposal Database and stores it in an SQL MI system on the Azure Cloud. It is these copies that are used for the preparation of the annual data submission.

## 3.2 Cross-Verification of Datasets

All Commonwealth authorised receivers of SBT are required to complete reconciliation sheets at the end of each season that are then cross-checked against catch disposal records and catch documentation scheme records. This is called the Audit Level 1.

There are a number of triggers (such as discrepancies in the Audit Level 1) that can trigger the Audit Level 2, which involves AFMA officers examining the books and invoices of the company involved.

During the preparation of the annual data submission, data from the Tow Cage Monitoring Database are cross-referenced with data from the Daily Fishing Logs Database and Catch Disposal Database to ensure accuracy of results. Any discrepancies are tracked down to original forms, if required.

Lengths and weights in the Tow Cage Monitoring Database are graphed to identify any outliers.

# 4 Closing Remarks

The description of data preparation and submission in this report applies to the 2020 and 2021 commercial fishery catch and effort data supplied to the CCSBT. ABARES can provide more details of data collection and data processing methods upon request.

# Appendix A: Example Scientific Logbook Forms (AL06, TPB03A, PS01A)

Canberra Mail Centre ACT 2610  Boat Name  Cormo	rant	NOTE:	00	NOT U	SE A SIN		GE FOR I		LFB9		HIP		Log		py – Se	age N
Port Departed		Date Dep	arted				NG PERIO	, [	19 /	6 /	07	[	24	_	6	/ 07
SYDNEY		25/	6	/ 07	, Id	lid not wo	rk between	L	19 /	0 /	07	and	24	/	0	
Port Returned		Date Ret	umed				Codes PLEA ather 2 – In			Broken Dov	vn					
ULLADALLA		27 /	6	/07	4	– Steamin 0 – Refit				Other Fishe		0				
SHOT INFORMATION	Shot 1			/6/07		Shot 2			/6/07		Shot	3 Dat	е			
Target species		Yellow:			re		Yellow			e	_					
Start set time (24h) Start set Lat. (dd mm)	$\vdash$	33	300	<u>)</u> 35		$\vdash$	36	)23	31		$\vdash$					
Position Long. (ddd mm)		15		42			15		55							
End set time (24h)			0610					)51!								
End set Lat. (dd mm)	_	35		19			36		<u> 25</u>		_					
Position Long. (ddd mm) Start Haul time (24h)		15	500	40 <u> </u>		$\vdash$	15:	.300	40 <u> </u>		$\vdash$					
Start Haul Lat. (dd mm)		35		20			36		20							
Position Long. (ddd mm)		15	1	41			15	1	42							
End Haul time (24h)			2200					900								
End Haul Lat. (dd mm) Position Long. (ddd mm)	$\vdash$	33 15		<u>36</u> 40		$\vdash$	36 15		<u>30</u> 56		$\vdash$					
Vessel shooting speed (kn)		10	7	70			10.	7	JU							
Main line length/Hooks		30 nmikr	<u>)</u>	100	O hooks		25 nm/kr		700	hooks			nm/km			ho
Line shooter used (CIRCLE)		Yes		No		_	Yes		No			Yes			No	
Seabird mitigation measures used (CIRCLE) (see template)	CHUT		PSBL DYED	NSET) OTHER	NAPP	CHUT	E CAPS	PSBL DYED	OTHER	NAPP	CHU			SBL YED	NSET OTHER	LWEI NAP
Targeted depth (in metres)  No. hooks between bubbles		30 mi		100	max		30 mi	_	100	max			min			m
No. of lightsticks used	$\vdash$		6 500			$\vdash$		6 300	)		$\vdash$					
Bait type(s)/	SQC		700		50 Kg	SQC				35 Kg		В	s	L	D	
source(s)/life status/weight(s)			+					+			-	В		١.		
used for shot	MA\	y B S  Est. Processed	_	No. Fish	50 Kg	PIL No Fish	B S Est. Processed	Form		45 Kg	No. Fish			Form	D No Fiel	DISC
CATCH DETAILS	Kept	Wt Kept (kg)	Code	Discarde	d CODE	Kept	Wt Kept (kg)	Code	Discarde	CODE	Kept	Wt Kep			No. Fish Discarde	d RETA
Yellowfin Tuna Bigeye Tuna	11 4	350 150	GG GG	3	US	6	480 160	GG GG		DM TL		-	-			-
Albacore Tuna	7	50	W			4	40	W	1	112			-			+
Southern Bluefin Tuna																
Broad bill Swordfish						2	90	TR					_			
Striped Marlin Shortbilled Spearfish	1	35	TR	-	-					-	-	-	$\rightarrow$	_		+
Ray's Bream				+-	+	3	10	GG			$\vdash$	$\vdash$	$\dashv$	_		+
Moonfish							10	00				$\vdash$				$\top$
Rudderfish																
Oilfish/Escolar				_							_	_	_			_
Dolphinfish Wahoo	$\vdash$			-	-						-	-	+	_		+
Lancetfish	$\vdash$			4	UM	$\vdash$					$\vdash$	$\vdash$	+			+
Short Finned Mako Shark	1	80	TR		5111				1	US						
Bronze Whaler Shark																
Dusky Whaler Shark Blue Shark				-	+	$\vdash$			4	1.144	_	-	+			+
Oceanic Whitetip Shark	$\vdash$			+	+	$\vdash$			4	UM	$\vdash$	-	+			+
													$\dashv$			
Thresher shark									1	UM						
Yellowfin	4	60	GG	-	SD				-	_		_	$\perp$			+
Bigeye  Bigeye	3	20 25	GG W	-	SD	$\vdash$						-	+			+
E Digeye	٦	20	VV	$\vdash$	+	$\vdash$			+		$\vdash$	$\vdash$	+			+
Species	_	Numbe	r Rele	a se d Dea	d		Numbe Vive	r Rela	eased Dead	1		Alive	lumber	Relea	sed Dea	d
Species Blue Warlin				1			1	T	2001						200	
Black Marlin								I								
id you have an Observer	on Boar	d (circle)	No	/ Ye	s Obs	erver Trip I	D	Co	ncessio	n holder o	or autho	rised a	igent -	l cert	ify that curate	the recom
		nave an inte				Yes	/ (No)	_	inted Nar			AP E				
to complete this form:		r Threatene s of all Listed M					$\overline{}$			Т	īm G	arde	ener	•		
10 mins	on the L	isted Marine an	d Threa	tened Spec	cies Form at ti	he back of th	e logbook.	+								
								I Ci	gnature:					Date		
Comments: 5 fish dar	naged b	oy sharks	in f	irst sl	not but	fish sti	II	3		, ,						
5 fish dar retained	naged b	oy sharks	in f	irst sl	not but	fish sti				jarde	ener		2		6	/ 07

NOTE • If tagged fish / animals or banded birds are captured, please complete tag form at back of book and return to AFMA.

Muspement Habries Australian Purse Seine and Pole Daily Fishing Log - For Southern Bluefin Tuna Only TPB03A

CONTRACTOR OF COMPANIES					,											
Log Book No: Page No:	Page N	01	Boal	Boat Name:	SARDINE	ı.					Dist. Symbol: LFB123	nbol:		Fishing Met Purse Seinin	hod Used? (tick g 📈 Polir	Fishing Method Used? (tick appropriate box) Purse Seining Poling
NON-FISHING COD	DES (NF	1 Bad	Weather	16 Shelter	NON-FISHING CODES (NF) 1 Bad Weather 16 Sheltering 3 Broken Down 6 Searching 7 Cage Towing 4 Steaming 11 Other (Specify)	earching 7 Cage Towing	4 Steaming	g 11 Other (Specify)			Trip Det	ails Date	Departed 75	1 1 1 16	, Date Returned	Trip Details Date Departed
Date of Fishing Code?	Code (Sode)	L.	Search Details		Fishing Details	otails		Total Weight and Type of Caught (if applicable)	Total Weight and Type of Balt Caught (if applicable)		Estim	nted Cat	Estimated Catch Details		Towing	Towing Details
Date	betail seboO avods	Hours Searched	Spotter Plane (V/V) SpeaU	Start Time (24hr) (local time)	Latitude	Longitude	No. Poles Used? (if eppicable)	Spedes	Kgs Caught	SBT Weight (kg)	Pole only No. of Fish Estimated %	of school	Mortalities Number	Fish Refeased Estimated Weight	Estimated Weight Transferred	Tow Cage Number
151 1116	*										_	_				
161 7 176		5	N	2010	32,70'	-132'30'				10,000	- "	06	1	0	20,000	790
771 7 176	20															
181 7 176	76											-				
191 7 176		N	N	2001	33'50'	131,20'				15,000	- 5	36	2	2000	73,000	786
191 1 116			N	1630	3354'	131'17'				000'9	**	80	0	0	000'9	790
201 1116	4															
/ /																
Comments:									ä							
															-	
Did you have an inte	an in	teract	ion with	th a liste	Did you have an interaction with a listed marine or threatened species? Please tick Yes	stened species?				Master of the Boat (Skipper) - I certify that the information provided on this form is a true and a	Boat (	Skipp on this	er) - I certify form is a tri	Master of the Boat (Skipper) - I certify that the information provided on this form is a true and accurate record.	ate record.	
If yes, please	enter	detail	ls on a	. "Warin	If yes, please enter details on a "Marine and Threatened Species" Form at the back of this book	Species" Form a	at the ba	ck of this book	, d	Printed Name: D. MATTHEW	HEW					
NOTE: If ta	gged	fish/ n form	anima and t	ls or ball ag to AF	NOTE: • If tagged fish / animals or banded birds are captured, please complete tag form at back of book and return form and tag to AFMA's agent.	ptured, please co	mplete t	ag form at bac	k of book	Signature: D. Matthew	kew			Date 20	ate 201 1 1 2016	94
	l															

FMA	Г		nery		3) ght													_				$\overline{}$	0		1
Original Copy – Send to AFMA	Page No	#	S Other Fishery (specify)	AILS	Bait caught (kg)											I cardify the information which I have provided on this form to be a complete					10		Please provide an estimate of the time taken to complete		
opy – S	Pag	ĥ.	<b>5</b> 0	BAIT/CHUM DETAILS	t caught											be a co					Date /	۱.	to co		
iginal C		#		T/CHU	sies of bail each day											form fo					2		taken	mins	
Ö	N pol	#		BAI	List species of bait caught each day											on this							time 1	Ē	
					retained catch					_						pepho							of the	<b>∞</b>	
				species	Estimated Wt (kg) Non-			1	1	300						have pr		Agent	ller		e r		nate o	=	
			6 Searching	s target	Estimated % of school caught			20	95	09						which /		morised	L Waller		Waller		n estir	this form	
			<b>6</b> Se	ame to indicate t	Spec.				009							negou	į.	04 A	Τ		$\geq$	•	ide aı	ŧ	AFMA
TCH			ш	name to	Other Spec. (list above)				9							no futon		n Holde Name			, <u> </u>	1	e prov		d tag to
JR CA			4 Steaming	low fish	Southern Bluefin Tuna											arthy ti	na secon	Concession Holder or Aumorised Agent Printed Name			Signature		Pleas		orm an
<b>A</b> 5		807	4 Ste	ed xod												٥	<b>5</b> (	3 -				_	_		return
SO1		LFB 8071	ш	CATCH DETAILS - Estimated Weights per Shot (kg) - tick box below fish name to indicate target species   KINGFISH	Yellowtail Scad		55																		ok and
<b>-</b>			3 Broken	Shot (k			1	3	00																k of box
<b>6</b> 0 × ×	ľ	sels	, C	hts per	Blue Mackerel		16		21,000																at bac
g L		Distinguishing Nos. of assisting Pole vessels		ed Weig	Jack Mackerel			7	5																ag form
Din CINE		nguishi sting P	Z Port	Estimat	Mac				1												ш		No.	book.	plete t
Fisl Nor		Disti		AILS - I	Yellowfin Tuna				1	50	B					of Trip					I FIS			of this	ise con
¥ M M			ther	H DET/				0		~		7				at End		OVE		OVE	RESE		k Yes	e back	ed, plea
Purse Seine Daily Fishing Log – PS01A		09	1 Bad Weather	САТС	Skipjack Tuna			9,000		7,500	6		_			Complete at End of Trip	01	WALKER COVE	0	WALKER COVE	BASIL'S FRESH FISH		Did you have an interaction with any wildlife or other protected species? Please tick Yes	ner Protected Species" Form at the back of this book.	animals or banded birds are captured, please complete tag form at back of book and return form and tag to AFMA
ine ISE T	loqu	I.FB			N/Y Isoa Blog			Y	N	Y		7				ទី	16.1.10	WALF	21.1.10	WAL	BASI		s? Ple	s" For	rds are
Se ASE U	Diet Svr	Jist. oy	TICK APPROPRIATE NON-FISHING (NF) CODE BOX AT RIGHT					0	_			$ \leq $		Ž									specie	Specie	nded bi
rse PLE	F	_	NON-F BOX AT		Target Species hots Longitude (ddd mm)	–	_	0 2	5 0 0 5	2   1   2	_	_	1/2/	Š	<u> </u>						rksi		tected	tected	s or bar
			PRIATE	EST		_	_	2	2	5	_						ate	atrice	e e	ging	er/s of F		her pro	ner Pro	
NOTE: IF PC			APPRC (NF)	Fishing Details r log entries	Record Positions for Targ and Balt Shots and Balt Chots Latitude (dd mm)			1	1	5 1							Trip Start Date	Port of Depature	Trip End Date	Port of Landing	First Receiver/s of Fish		e or ot	and Oth	NOTE • If tagged fish /
NOTE			TICK	Fishing or log e	rd Posit an ude nm)	-	_	3 0	7 4 2	8   1   5		_		_			ij	Port	Trip	Port	Firs		wildlif	ildlife	f tagge
Ī			/10	pesn e	Record Po Latitude (dd mm)		_	3 7	3 7	3 8	_		_	_	_								ith any	n a "W	<u>=</u>
			15/1	Fishing Detail	(emit lisool																		tion w	tails o	N N
			and 1	=	Start Time 1d 4S)			1015	1410	1120													interac	If yes, please enter details on a "Wildlife and Oth	
		XES!	/10		Sea Surface (C) Temp. (C)			21	22	20													ave an	ease e	
		RCF	7/ 1/	Search Details	Searched Spotter Plane Used (Y/N)		N	N	N	N							<b>10</b> 2	ρ	jack				you h	yes, p	
ority S	01.07	WATERCRESS	Ш	NF Code see	above	4	6 5	2	1	3	4						Anneny 300 kg		Damaged Skipjack				Did C	_	
Australian Fisheries Management Authority PO Box 7051	Roat Name	M	I did not work in this fishery between	- 8	Defail seboo	_		10	10	10							y Au.		aged				5	불	
Australian Fis Management PO Box 7051	Roat Name		I did not work in this fishery betw	Fishing Date	Date	1 /10	1 /10	1 /10	1 /10	1 /10	1 /10	_	_	_	_	Comments	Ann		Dam						
Austra Mana Po Bo	Roat	Boal	I did			16/	17/	18/	18/	19/	20/	_	_	_	_	ပ္ပီ									

# Appendix B: Example Catch Disposal Forms (CR4A. SBT03B, SBT04B)

	rm Bluefin Tuna Fishery Josal Record		Во	ok No.		p	age No.		
	Holder or Authorised Repres	entative to	Comp	lata					
	una International P/L	seniative to	Boat Name	Hunte	r IV		Dist. Symb	ol	0999
Area Fished Fishing Metho	od Pole Purse Seine	NSW Lo	SA ngline Date		QLD rolling		of the ti complete th	me	an estimate taken to rm.
Port Unloaded	Tuncarry	Date Unio	paded [	14 /	7/04				
Whole Ca	atch Consigned Part Catch (	Consigned	Book No.	Pag	le No.	ther CR	4A details		
Name of Rece	eiver Tuna Exporters P.	/L							
Name of Transporter	Bradley Transport		]	Type of Vehicle	Trailer Vehicle Reg		e/Time of De signment fro Unloadii	m p	
L			¹   1	Truck	YLT-091	14 /	7 /0	)4	15:30
<u></u>	SOUTHERN BLUEFIN TUNA	4							
Number of Fish	Iotal Accurate Weight Kg	Form Code	·						
3	300	В							
Part A to be		Form Code		W A B	means Whol means SBT gutted so tha a. the gill pla b. the tail is	that has at: ites are wholly re that has at: ites are	t - No Proce been gilled removed; ar emoved. been gilled not removed	and nd and	
Printed Name			$\neg$						*
JOHN W									
Part B	Velsh 12.  Ige that I have received for in of fish referred to in Part A.	4/7/O	on		Forward White 24 hours of unle Leave Green or Send the Blue a fish to the recei	oading. opy in bo and Yelk	ook. ow copies w		ne
PETER E	RADLEY			L					
Signature & D	ale								
Peter T	Bradley 1	417 10	1						,

# SBT03B Southern Bluefin Tuna Fishery Farm Transit Log

Vo:

Section 1								
Carrier	Boat Name	MARY LO	U			Dist. Symbol	DE 1	23
Pe	ermit Holder	A B CUTT	ER				rier Boat Number	400100
Tow Cage	ID Number	T800						
Fish Rec	ceived From	✓ Purse Sein	ne Boat – Co	omplete Sec	tions 1, 2, 4	and 7, then Secti	ion 5 or 6	
Fish Red	ceived From	Carrier Boa	at – Comple	te Sections	1, 3, 4 and	7, then Section 5	or 6	
Section 2	!			Transfer	Details			
Name of Pu	rse Seine Boa	ıt Dist. Symbol		& Time sfer Started		ate & Time ansfer Finished	Estimat Weight (To	e of SBT02 SBT02 onnes) Book No. Page No.
BLUE	OCEAN	333	20 /12 /0	9:30	22 / 12	/09 11:30	50	111 05
Section 3								
Carrier	Previous Boat Name					Dist. Symbol		
SBT03A	Log No:	Page No:	Mortalities	of Retained Recorded i evious SBT(	n Box G	61		of Mortalities in Box "G" of BT03B
Section 4	1		Record	of Mortalit	ies During	This Tow		
Date/Time	20/ 12 /	09 09:30	Record	d a Date + N for Each 2	lumber of M 4 hr Period			
Date	20/12	21/12	22/12	23/12	24/12	2		
Number	5	1	3	4	2			
Date						T		
Number								
Date				Y				
Number								
Total Mortaliti	ies During Thi	s Tow		F 15			rogressiv talities (E	
Total Mortaliti	ies Retained t	o Land During	This Tow	G2 <b>4</b>		Progressive Retained to Lar	Total of N	fortalities G2 = G3) G3 4
Section 5	4	То	w Cage Tr	ansferred	To Anoth	er Carrier Boat		•
Carrier	Boat Name	MISTY M	00N			Dist. Symbol	FJ30	08
	SBT03B Book No	SBT0 Page				Date/Ti Cage Tra	ime Tow nsferred	25/ 12 / 09 06:30
Section 6			Fish T	ransferred	l To Fish I	Receiver		
Date/Tim Transfer Ende		<i>l</i> :	Receive	Name of F r Permit Ho				Fish Receiver ermit Number
Section 7								
		nformation w or their Agent	vhich I hav	e provide	d on this f	form to be a co	mplete a	nd accurate record.
D. C.	ON MAN		Sign	nature (	T. Manning			Date 25 / 12 / 09

#### SBT04B Log No: Page No: Southern Bluefin Tuna Fishery Farm Catch Disposal Record Tow Cage ID Number T600 Fish Receiver McNally Fresh Fish Permit Holder Name Carrier Boat/s Page No: Log No: Fish Receiver SBT03B Log and 9999 Permit Holder Number 15 Page No/s Progressive total of all mortalities during tow (G = SBT03B) 17 Total number of mortalities recorded from date of receipt of tow cage 2 Record the number of retained to land mortalities from the date 2 of receipt of the tow cage. Transfer from Tow Cage to Farm Farm Number Transfer Date Live Fish Count Cage No. 29/01/10 COI 4,802 30/01/10 C02 1,098 5,900 Count Total Total Number of mortalities 35 Weight Total 107675 D = C x E (E: Average Weight in Kg) Total Weight of mortalities H = F x E 638.75 (E: Average Weight in Kg) I have had the opportunity to witness the verified count conducted by AFMA's Agent and I agree with and verify the count taken. I declare that the information which I provide on the form to be a contained and accurate record. Total Weight of Fish in Kg 108313.75 Video Reference Number (1) FRP Holder E. Watson No. of Videos viewed (2) FRP Watson Date: 2 / 2 / 10 2 Video Reference Date Signature Part 2 I authorise AFMA to deduct the SBT kilos of quota rded in box | above from my/our quota holdings: SFR SFR Holder A. Brazil A. Brazil Date: 2 / 2 / 10 Signature Part 3 Boat 1 Boat 2 Boat 1 Boat 2 Purse Seine Boat Name Dist 0253 TUNA 1 Symbol Boat 2 Log No: Number of mortalities during Log No: Page No: Page No: 16 SBT02 pursing and transfer to tow cage Number of mortalities retained to land during pursing and transfer to tow cage Progressive total of retained to land mortalities during tow (G3=SBT03B) J1 Average Weight sample from Tow Cage Name of Person Sampling Sample Date Signature of Person Sampling 28 / 1 / 10 T. Smith T. Smith Average Weight in Kg No. of Fish taken from tow cage Boat 1 Boat 2 Farm Stocking Form No. 18.25 F\$AU 10 00101 42 I declare that the information which I provide on the form to be a complete and accurate record. AFMA Agent's Name AFMA Agent's Signature Т. Рорру Date: 3 / 2 / 10

# Appendix C: Tow Cage Size Monitoring Report

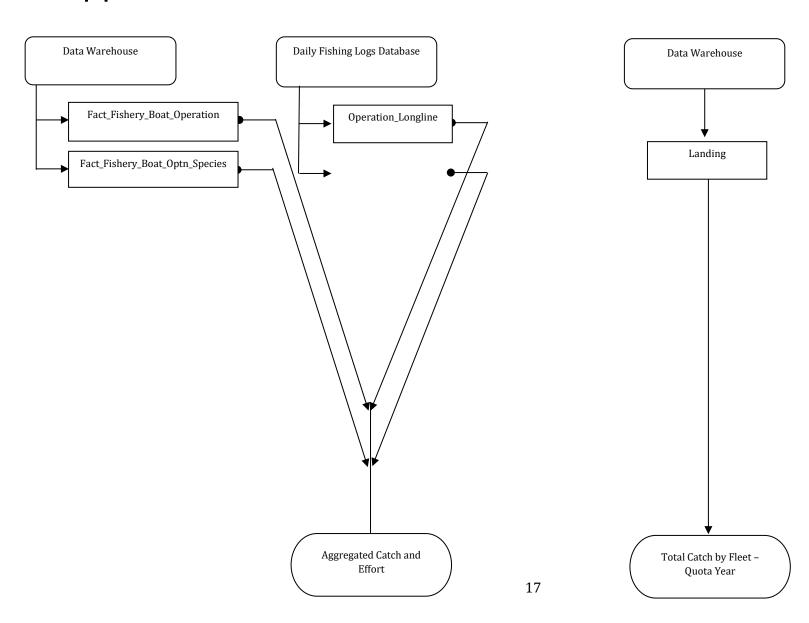
# Southern Bluefin Tuna Fishery Farm Catch per Tow Cage

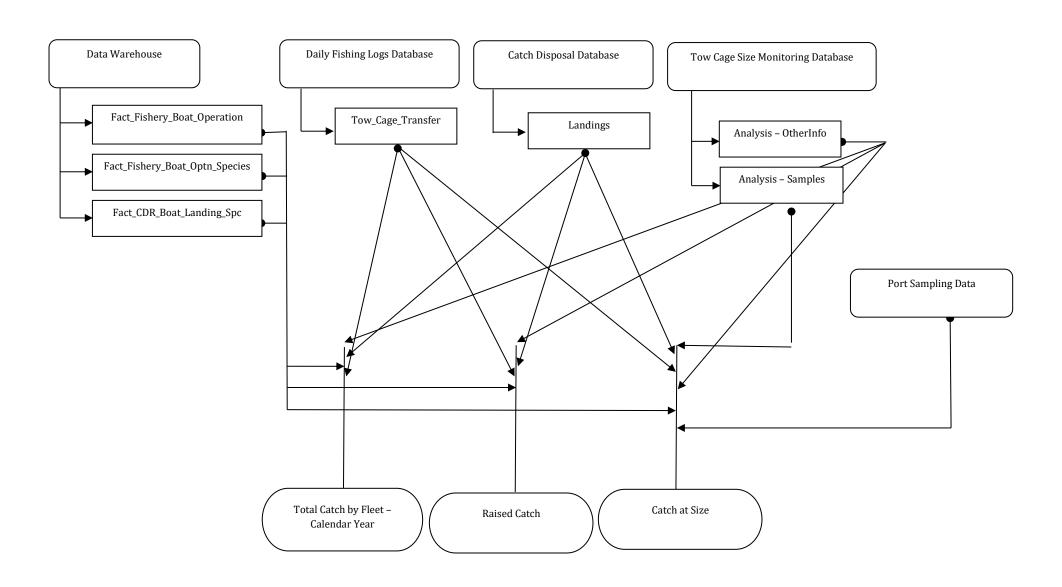
		Tow Idea	ntification		
Tow Cage ID Tow Number for Season			Catch Disposal Fo		Book No. Page No.
		Catch In	formation		
Catcher Vessel			AFMA Forms		
Capture location					
Date of First Transfer to Tow Cage					
Date of Last Transfer to Tow Cage					
Tow Vessel					
DateTow Ended		_	Total Weight of Fish Captured in this Tow		#Tunol
Number of Mortalities during Catching			Estimated Weight (k		#Type!
Number of Mortalities during Tow			Total Number of Mor	talities:	
Number of Mortalities between end of Tow and Release to Farm			Total Number of Fish	n:	
		Average Weight S	Sample Information	1	
Sample Da	ate	Witnesses	Avera	age Length	Average Weight
		Fish Count	Information		
Transfer Date	Video Count	Tonnage	Static Cage ID	Stat	ic Cage Owner
		#Type!			
Total number of live fish counted:	0	0			

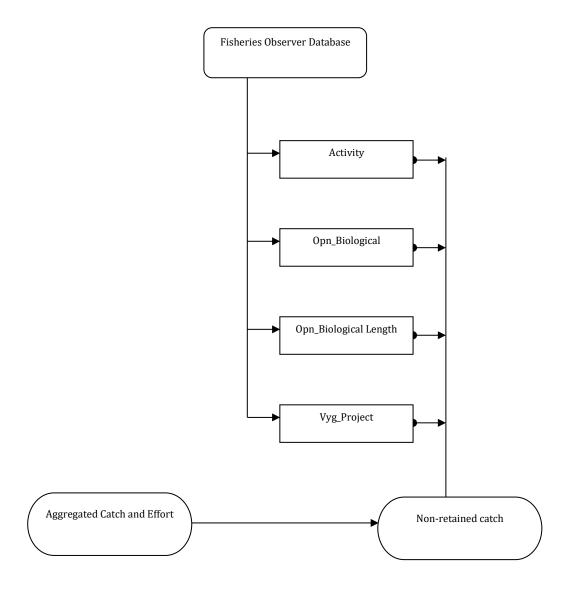
### Data preparation

		To	w Identification	
Tow Cage ID Tow Number for Season		_	Catch Disposal Form Fish Receiver Number:	Book No. Page No.
		Aver	age Weight Data	
	40 Fish Sample		Number of Under 10kg	Fish
Weight	Length	Tag	Under 10I	
			Weight	Length

# Appendix D: Flow of Data from Data Sources to Reports







# References

CCSBT, 2012, Report of the Seventeenth meeting of the Scientific Committee, 27–21 August 2012, Tokyo, Japan.

Eveson, P 2011 *Updated growth estimates for the 1990s and 2000s, and new age-length cut points for the operating model and management procedures*, CCSBT-ESC16/1107/09, CCSBT 16<sup>th</sup> Meeting of the Scientific Committee, 19–28 July 2011, Bali, Indonesia.

Preece A, Cooper S & Hartog, J 2004, *Data post-processing for input to the 2004 stock assessments and comparisons of 2001 and 2004 assessment datasets*, CCSBT-ESC9/0409/27, CCSBT 9<sup>th</sup> Meeting of the Scientific Committee, 13–16 September 2004, Jeju, Korea.